IFC Monthly MARSEC Report Map April 2017

The Information Fusion Centre (IFC) Monthly MARSEC Report Map aims to provide the shipping industry with a graphic situational awareness review of the eight maritime threats monitored by the IFC in its Area of Interest.



INFORMATION FUSION CENTRE

103 Tanah Merah Coast Road, #02-01

Singapore 498750

Tel: +65 9626 8965 (Hotline)

+65 6594 5728 (Office)

Fax: +65 6594 5734

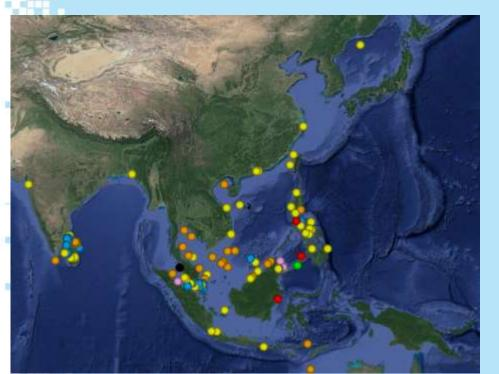
ifc_do@defence.gov.sg

www.infofusioncentre.gov.sg



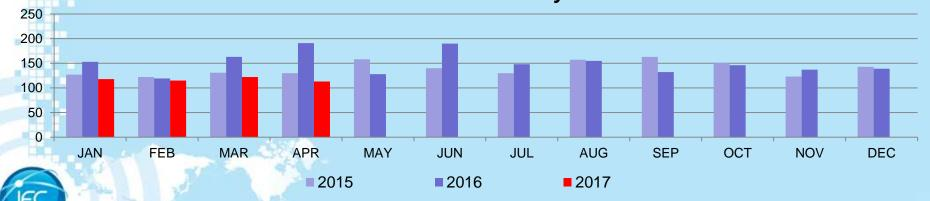


IFC AOI - MARSEC EVENTS APRIL 2017

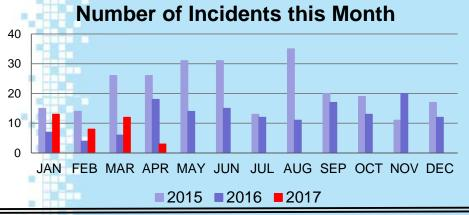


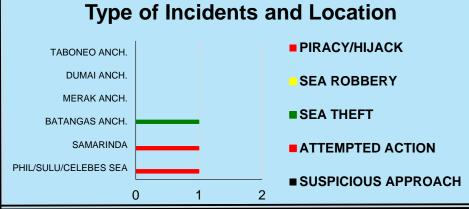
APRIL 2017		TOTAL 2017	APR 2016	APR 2015
Piracy / Sea Robbery	3	31	18	26
IUU Fishing	32	119	63	29
Irregular Human Migration	7	23	13	8
Maritime Incident	47	182	54	39
Contraband Trafficking	26	108	42	27
Weapons Trafficking	0	0	0	1
Maritime Terrorism	1	7	2	0
Others	1	4	1	0

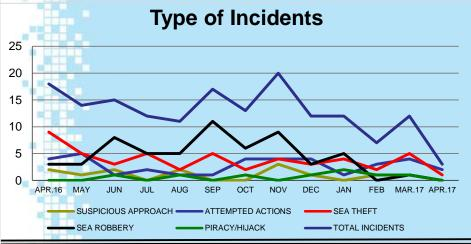
Total Number of Incidents by Month



TRAPS & MT – April Executive Summary







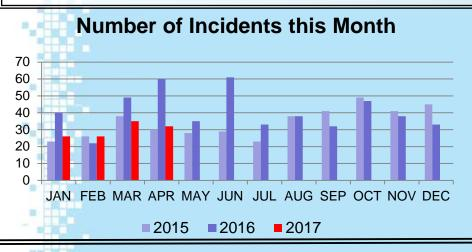


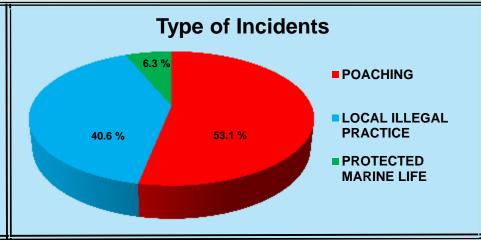
KEY EVENTS:

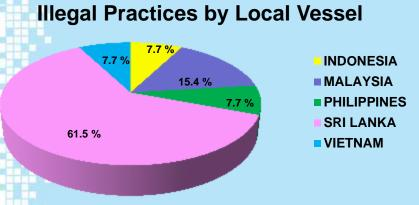
- MV DOÑA ANABELLE was fired upon and boarding was attempted 50 NM off Zamboanga del Norte. The attempt was thwarted by the timely presence of Philippine Government forces after receiving a distress call. It has not been confirmed the perpetrators were related to the ASG.
- In this period no ASG attack with maritime nexus were recorded in Sulu and Celebes seas, attributed to Philippine Government forces operations carried out in said area. The incident reflected in the data was a case of a hostage beheading.



IUU Fishing - April Executive Summary





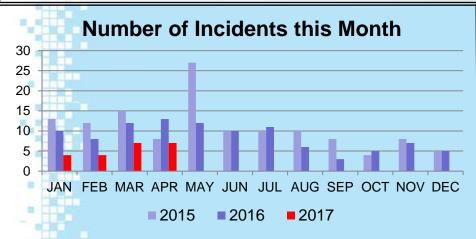


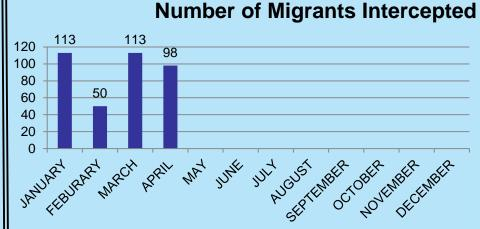
KEY EVENTS:

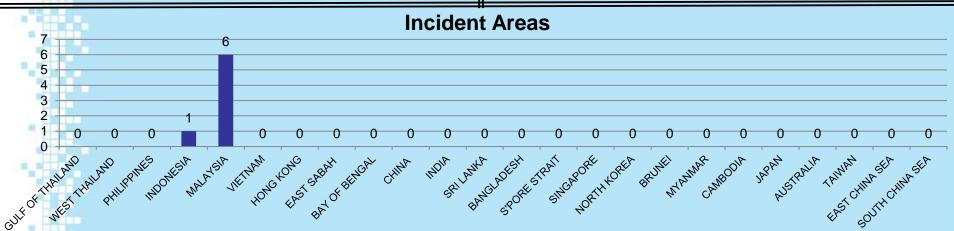
- A water-gel explosive was found for conducting IUU in Sri Lanka's waters. It is a fuel sensitized explosive mixture consisting of an aqueous ammonium nitrate solution. Water gels that are capinsensitive are referred to under United States safety regulations as blasting agents.
- The numbers in some areas may be attributed to the stringent preventive measures undertaken by the local authorites as well as active reporting of the incidents by resident media.



Irregular Human Migration - April Executive Summary





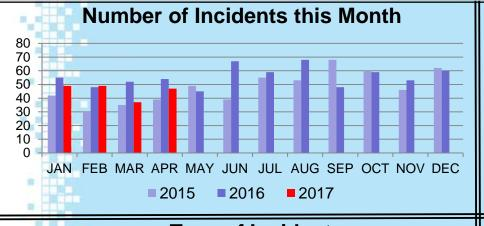


KEY EVENTS:

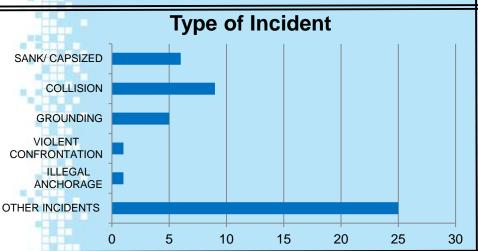
- IHM figures for Apr are significantly inflated by one incident involving the apprehension of 43 Indonesians whom were deemed to be illegal workers by Malaysian authorities off Palau Hiijau on 09 Apr.



Maritime Incidents - April Executive Summary







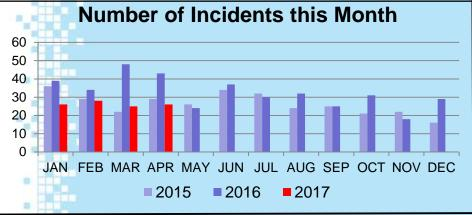


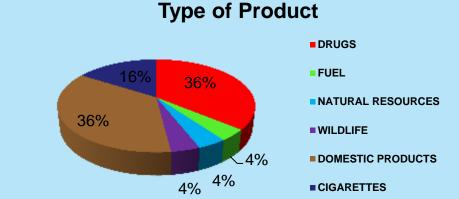
KEY EVENTS:

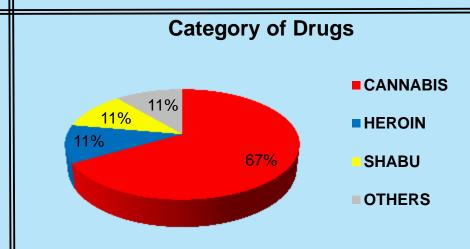
- From 03 Apr to 18 Apr, a container ship experienced a prolonged fire off Sri Lanka and Colombo port.
- On 12 Apr, for the second time in two months, a vessel ran aground in the Karimata straits.
- On 18 Apr, the vessel CHUAN HONG 68, which was suspected of illegal activities in the Indonesian waters escaped from authorities. CHUAN HONG 68 has been apprehended by Indonesian Coast Guard.



Contraband Trafficking - April Executive Summary





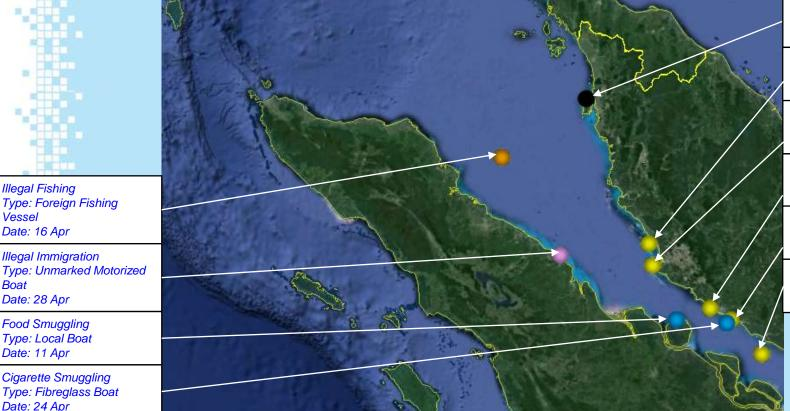


Notes:

The numbers in some areas may be attributed to the stringent preventive measures undertaken by the local authorites as well as active reporting of the incidents by resident media.



MALACCA STRAIT



Consumption Of Drugs Type: Fishing Boat Date: 08 Apr

SAR (One Missing) Type: Fishing Vessel

Date: 18 Apr

Aground

Type: Container Ship

Date: 07 Apr

Cadaver Found Type: Info Gap Date: 02 Apr

SAR (Two Missing) Type: Fishing Boat Date: 06 Apr

Missing Crew

Type: General Cargo Ship

Date: 04 Apr



Illegal Fishing

Date: 16 Apr

Date: 28 Apr

Date: 24 Apr

Food Smuggling Type: Local Boat Date: 11 Apr

Cigarette Smuggling Type: Fibreglass Boat

Illegal Immigration

Vessel

Boat

Type: Foreign Fishing

SINGAPORE STRAIT

Commodities Smuggling Type: Jongkong (Long Boat)

Boat) Date: 05 Apr

Contraband Smuggling
Type: Info Gap

Date: 22 Apr

Alcohol Smuggling Type: Info Gap Date: 17 Apr

Alcohol Smuggling Type: Info Gap Date: 20 Apr

Collision

Type: Chemical/Product Tanker and General Cargo

Ship

Date: 03 Apr

Food Smuggling Type: Wooden Cargo

Date: 19 Apr



Illegal Migration Type: Boat Date: 09 Apr

Illegal Migration Type: Foreign Boat Date: 07 Apr

Lost Communications Type: Sailing Yacht

Date: 29 Apr

Cigarettes Smuggling Type: Local Boat Date: 30 Apr

Cigarettes Smuggling Type: Info Gap

Date: 19 Apr

Arrested

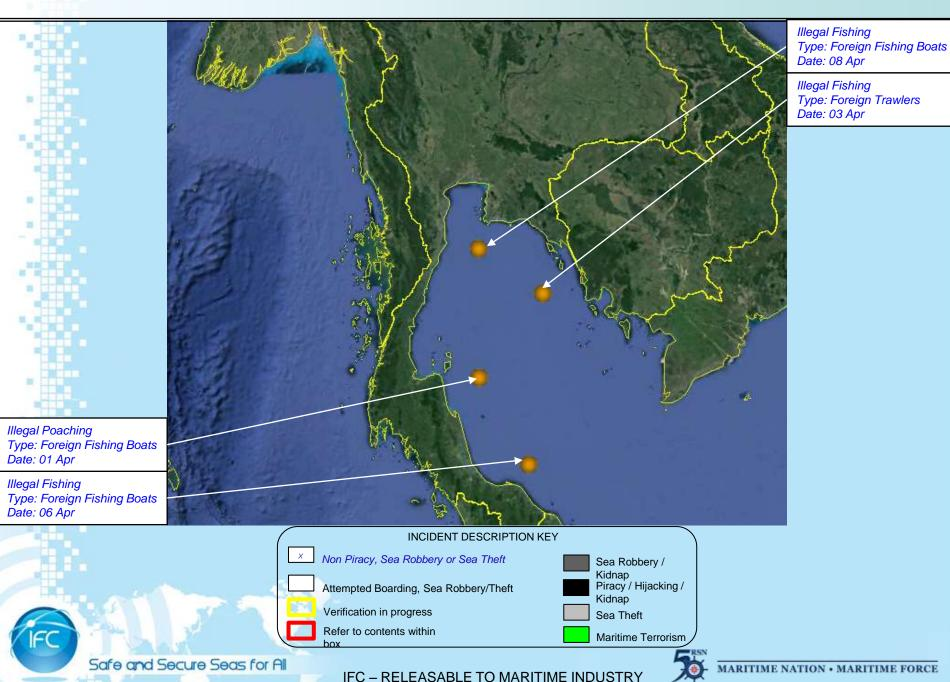
Type: Product Tanker Date: 23 Apr

Fuel Smuggling Type: Tugboat Date: 03 Apr

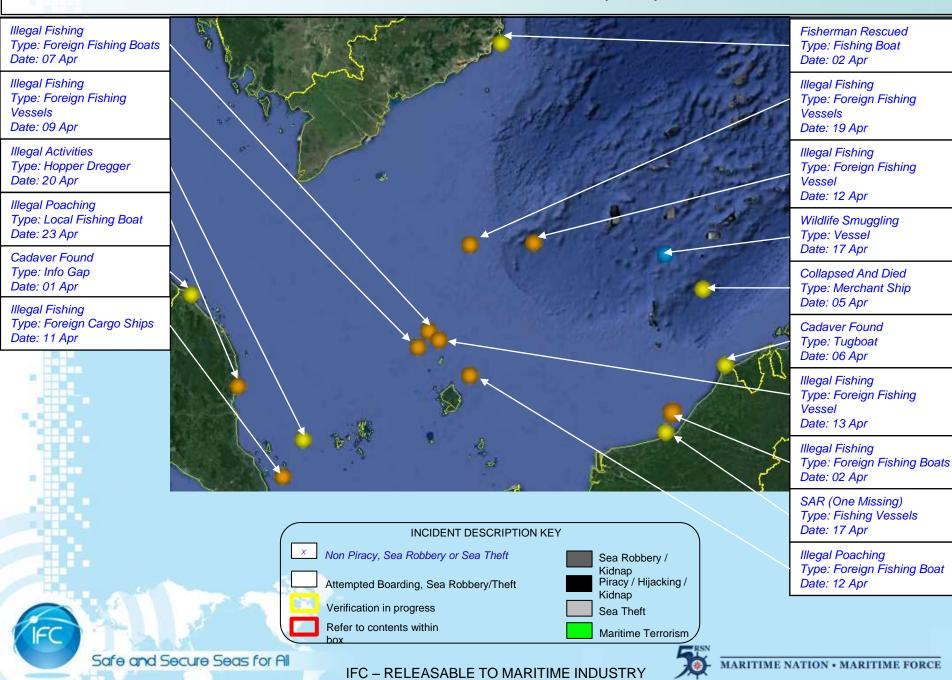
Cigarettes Smuggling Type: Speedboat Date: 03 Apr



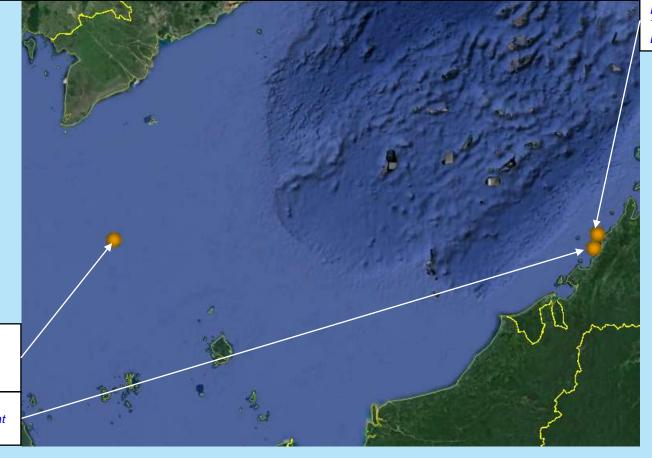
ANDAMAN SEA & GULF OF THAILAND



SOUTH CHINA SEA (1/2)



SOUTH CHINA SEA (2/2)



Illegal Fishing Methods Type: Local Pump Boats

Date: 12 Apr

Vessels Date: 30 Apr

Illegal Fishing Type: Foreign Fishing

Illegal Fishing

Type: Foreign Fishing Boat

Date: 24 Apr



SOUTH CHINA SEA & PHILIPPINES (NORTH)/ PHILIPPINE SEA

Collision Type: Bulk Carrier Date: 18 Apr

Allision (Five Injured)

Type: Ferry Date: 03 Apr

Illegal Fishing Methods Type: Foreign Fishing Boat

Date: 06 Apr

Rescue At Sea (11 Rescued) Type: Fishing Boat

Date: 14 Apr

Collision (Three Rescued) Type: Cargo Ship & Fishing Vessel

Date: 08 Apr



Collision (One Missing) Type: Oil Products Tanker

Date: 01 Apr

Aground (346 Evacuated) Type: Passenger Ship

Date: 07 Apr

Capsized (25 Rescued) Type: Motor Banca

Date: 13 Apr

Rescue At Sea (15 Rescued)

Type: Motor Banca Date: 16 Apr

Illegal Fishing Type: Bancas Date: 07 Apr

Cadavers Retrieved Type: Info Gap

Date: 23 Apr Sea Theft

Type: LPG Tanker

PSN: 13°40'0"N, 121°3'0"E

Date: 22 Apr

Engine Malfunction (Six

Rescued)

Type: Motor Banca Date: 20 Apr

Drugs Smuggling Type: Info Gap Date: 09 Apr



Attempted Boarding, Sea Robbery/Theft

Verification in progress

Refer to contents within

Piracy / Hijacking / Kidnap

Sea Robbery / Kidnap

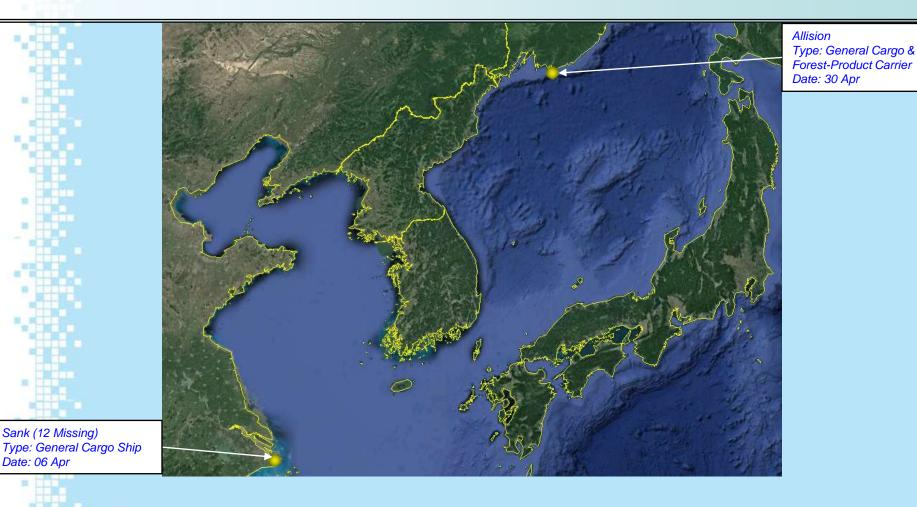
Sea Theft

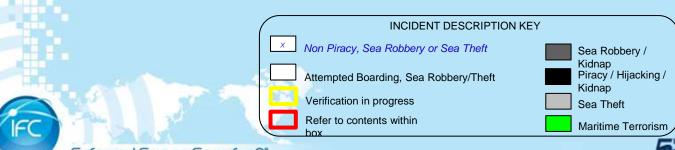
Maritime Terrorism



Safe and Secure Seas for All

EAST CHINA SEA – YELLOW SEA





Sank (12 Missing)

Date: 06 Apr

PHILIPPINES & SULU SEA

Collision (27 Assisted) Type: Motor Bancas Date: 17 Apr

Capsized (Four Rescued) Type: Motor Banca

Date: 25 Apr

Hostage Beheaded Type: Fishing Boat PSN: 5°48'60.00"N, 121°

9'0.00"E Date: 13 Apr

Illegal Immigration Type: Info Gap Date: 25 Apr



Fisherman Missing Type: Info Gap Date: 03 Apr

Violent Confrontation
Type: Fishing Vessel &
Small Boat

Small Boat Date: 23 Apr

Cadaver Recovered Type: Info Gap Date: 06 Apr

Engine Malfunction (284

Rescued)

Type: Passenger/Cargo

Ship

Date: 01 Apr

Lost Propulsion (619

Evacuated)

Type: Passenger Ship

Date: 17 Apr

Fired Upon

Type: Cargo Vessel PSN: 7°44'0.00"N, 121°51'0.00"E Date: 18 Apr



CELEBES SEA – NORTH SULAWESI NORTH MOLUKU ISLANDS

Human Trafficking Type: Info Gap Date: 12 Apr

Illegal Immigration Type: Foreign Boat

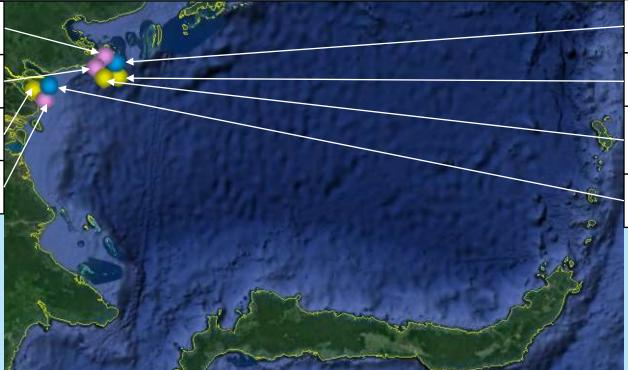
Date: 30 Apr
Fire On Board

Type: Wooden Cargo Ship

Date: 18 Apr

Illegal Immigration
Type: Motorized Boats

Date: 13 Apr



Drug Smuggling Type: Info Gap Date: 12 Apr

Cadaver Found
Type: Fishing Boat

Date: 18 Apr

Capsized (One Died, Three

Injured)
Type: Tou

Type: Tour Vessel Date: 19 Apr

Contraband Smuggling Type: Fibreglass Boat

Date: 07 Apr



JAVA SEA – MAKASSAR STRAIT – BALI SEA - FLORES SEA

Aground Type: Tanker Date: 12 Apr

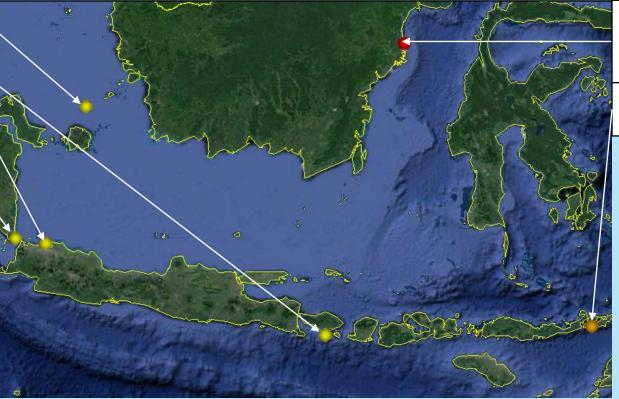
Collision (110 On Board) Type: Passenger Ship

Date: 26 Apr

Collision (21 Injured)
Type: Oil Products Tanker &

Cargo Ship Date: 07 Apr

Fire (113 On Board) Type: Ro-Ro Ship Date: 09 Apr



Attempted Sea Theft Type: Bulk Carrier PSN: 0° 15.70' S, 117°

34.50' E Date: 20 Apr

Blast Fishing Type: Fishing Boat Date: 16 Apr

INCIDENT DESCRIPTION KEY

X Non Piracy, Sea Robbery or Sea Theft

Attempted Boarding, Sea Robbery/Theft

Verification in progress

Refer to contents within

box

INCIDENT DESCRIPTION KEY

Sea Robbery / Kidnap

Piracy / Hijacking / Kidnap

Sea Theft

Maritime Terrorism



Safe and Secure Seas for All

ARAFURA SEA – BISMARCK SEA – SOLOMON SEA – PHILIPPINE SEA (SOUTH)

No Information Available





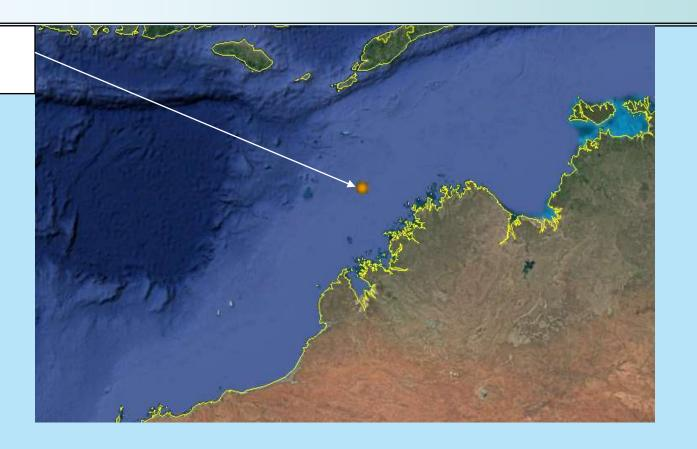




SAVU SEA – TIMOR SEA

Illegal Fishing
Type: Foreign Fishing

Vessel Date: 27 Apr







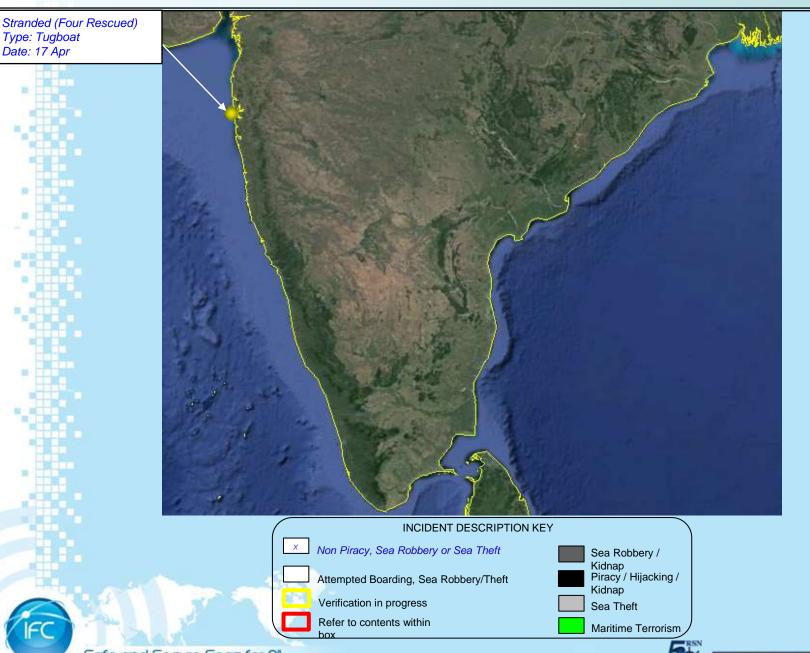
NORTH BAY OF BENGAL



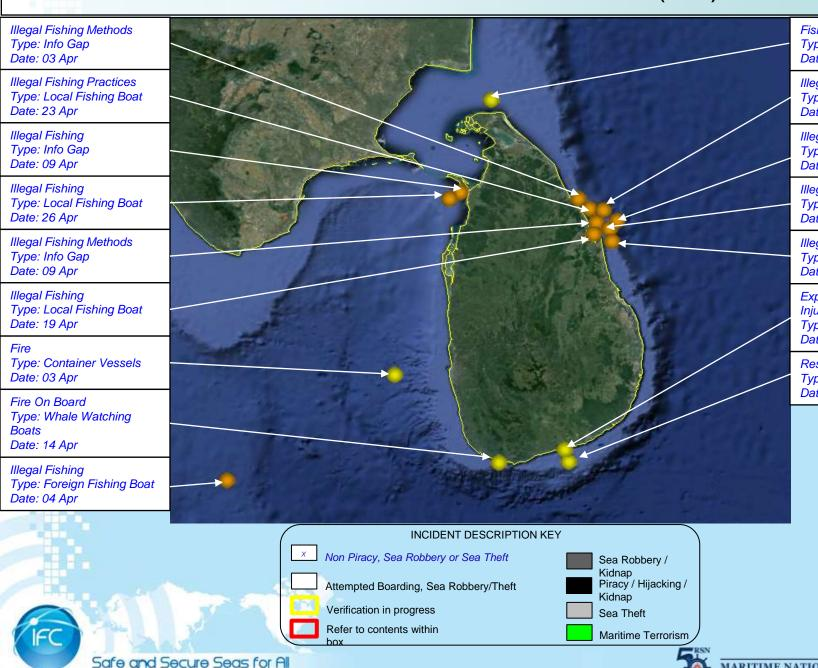




BAY OF BENGAL – INDIAN COAST



SRI LANKA – PALK STRAIT (1/2)



Fisherman Rescued Type: Fishing Trawler Date: 01 Apr

Illegal Fishing Methods Type: Info Gap Date: 03 Apr

Illegal Fishing Type: Local Fishing Boats Date: 16 Apr

Illegal Fishing Practices Type: Local Fishing Boat Date: 22 Apr

Illegal Fishing Practices Type: Info Gap Date: 17 Apr

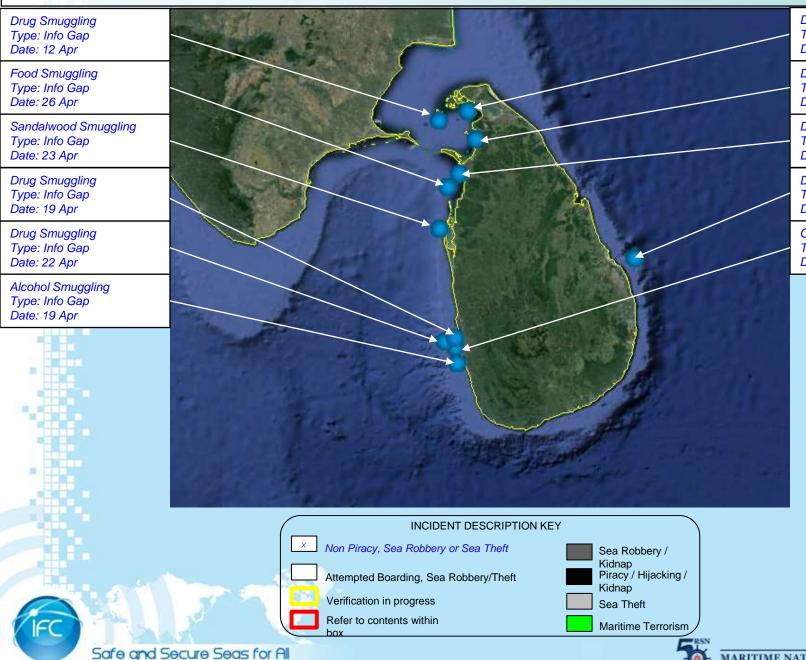
Explosion (One Dead, Four Injured)
Type: Fishing Trawler
Date: 24 Apr

Rescue At Sea Type: Yacht Date: 25 Apr

MARITIME NATION • MARITIME FORCE

IFC - RELEASABLE TO MARITIME INDUSTRY

SRI LANKA – PALK STRAIT (2/2)



Drug Smuggling Type: Info Gap Date: 18 Apr

Drug Smuggling Type: Info Gap Date: 01 Apr

Drug Smuggling Type: Info Gap Date: 01 Apr

Drug Smuggling Type: Foreign Fishing Boat Date: 02 Apr

Chemical Smuggling Type: Info Gap Date: 21 Apr

RECOMMENDATIONS

IFC Advises:

- 1. All mariners to report any incidents timely to the nearest coastal state and to the IFC at the earliest possible time.
- 2. Ships moving at slow speed or are choosing to remain at anchor in areas where sea robbery/theft is regularly reported should remain vigilant and adopt necessary and/or added security measures.
- 3. All mariners to take note on the description of the perpetrators and to take photos of the perpetrators if possible. Where available, CCTV footage capturing the incident should be provided to the coastal state authorities for follow-on investigation.
- 4. Shippers and Seafarers operating in Sulu Sea and in vicinity of East Sabah Waters are strongly recommended to be vigilant and to establish contact with both Malaysian and Philippines Authorities to report their presence. Please refer to IFC Spot Commentary 3/17 for the latest assessment of the situation in that affected area.
- 5. Shippers are advised to take note that the threat of terrorist activity in the maritime domain remains a possibility in the region due to ISIS and the Al-Qaeda. The possibility of this threat was previously quoted in Al-Qaeda's online magazine "Resurgence", which called for the disruption of global trade and shipping through acts of piracy, among other tactics. Shippers are therefore advised to exercise vigilance and to adopt self-defensive measures as stated in the Regional Guide to Counter Piracy and Armed Robbery Against Ships in Asia, especially when transiting narrow choke points and areas which are known to have experienced incidents of sea robbery/piracy.

Note: Information herein was derived from various internal and external sources such as Focal Points, OPCENs and other maritime stakeholders. Seafarers should remain vigilant especially in areas where the threat level is assessed to be of concern in accordance with the IFC's Assessments via its Weekly Report or Spot Commentaries. Ships should apply the appropriate security measures (such as Tugs and Barge Guide, Guide for Tankers Operating in Asia, or Regional Guide to Counter Piracy and Armed Robbery Against Ships in Asia, and if applicable, BMP4). Ship masters should also be aware and refer to the Maritime Security Charts Q6112 and Q6113, both published by the UK Hydrographic Office.

The IFC seeks your observations in the course of your normal business. The IFC would like to remind mariners to be mindful of national and international laws, company and other policy requirements and also health and safety obligations, whilst recording these observations. The reporting of such events to IFC does not absolve you of your obligations towards coastal/ port/ flag authorities.

CONTACT

CONTACT

In case of any doubt, incident at sea, suspicious approach or unusual observed activity at sea, please contact the IFC Duty Officer:

Email: ifc_do@defence.gov.sg

Tel: +65 9626 8965 (Hotline) +65 6594 5728 (Office)

Fax: +65 6594 5734

